

# The Power of Partnerships Two Arkansas Success Stories





### **Program Panel**

- Moderator
  - Tim Oosterhouse, USFS, Ouachita National Forest
- Lake Ouachita Vista Trail: Coalition for Trail Building
  - Jerry Shields
- Friends of the Ouachita Trail: Saving an Existing Trail
  - Jim Gifford
- Panel Discussion
  - Steve Weston, Recreational Trails Program, AR Hiway & Transp Dept.
  - Kirsten Bartlow, AR Game & Fish Commission
  - Brenda Meeks, US Army Corps of Engineers.
  - Al Gaithright, Citizen's Coalition

## Partnerships Were Key to Both



A Coalition Built Project

## Trail Concept

- 35-mile Hiking/Biking Trail on Southern Shore of Lake Ouachita
- Trail to link Seven Campgrounds and Six Resorts
- Includes a one mile ADA Accessible trail
- A Watchable Wildlife Trail Section



#### **Coalition Members**

- LAKE OUACHITA CFC
- US FOREST SERVICE
- US ARMY CORPS OF ENGINEERS
- ARK GAME & FISH COMMISSION
- ARK PARKS & TOURISM
- ARK HIGHWAY & TRANSPORATION COMM
- MONTGOMERY COUNTY
- MT IDA AREA CHAMBER OF COMMERCE
- LAKE OUACHITA RESORT OWNERS ASSOC

#### **FUNDING SOURCES**

- NAT'L RECREATIONAL TRAILS GRANTS
- AGENCY GRANTS
- GRANT MATCHING FUNDS
- COMMUNITY IN-KIND DONATIONS
- VOLUNTEER LABOR

#### **National Recreation Trail Grants**

- •FEDERALLY FUNDED GRANTS
- **•GRANTS ARE OFFERED ANNUALLY**
- •ADMINISTERED BY A.H.T.D. IN ARK
- •GRANTS REQUIRE 20% MATCH
- •REIMBURSEMENT TYPE GRANTS

## **Agency Grants**



- USFS
- US ARMY COE
- STATE Game & Fish
- STATE Parks & Tourism

### **Grant Matching Funds**

- LOCAL AREA BUSINESSES
- LOCAL CHAMBER OF COMMERCE
- INDVIDUAL TRAIL PATRONS
- LOCAL AREA VOLUNTEEER GROUPS

## COMMUNITY IN-KIND DONATIONS





- LOANED EQUIPMENT
- DONATED MATERIALS
- VOLUNTEER LABOR
- DONATED LAND

## **Construction Methodology**





- Mini-excavator
- Mini-tracked dozer
- Volunteer labor

## Why Build The Trail?









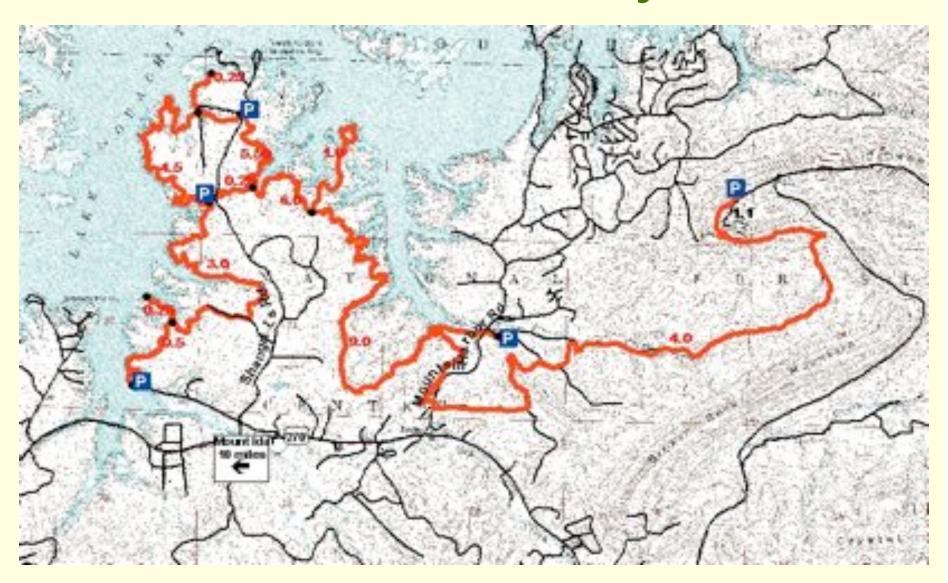
### **TRAILDOG VOLUNTEERS**





- 40 VOLUNTERS
- OVER 2500 CONSTRUCTION HOURS
- 500 HOURS OF MAINTENANCE SUPPORT

## The LOViT Today







# The Power of Partnerships Friends of the Ouachita Trail



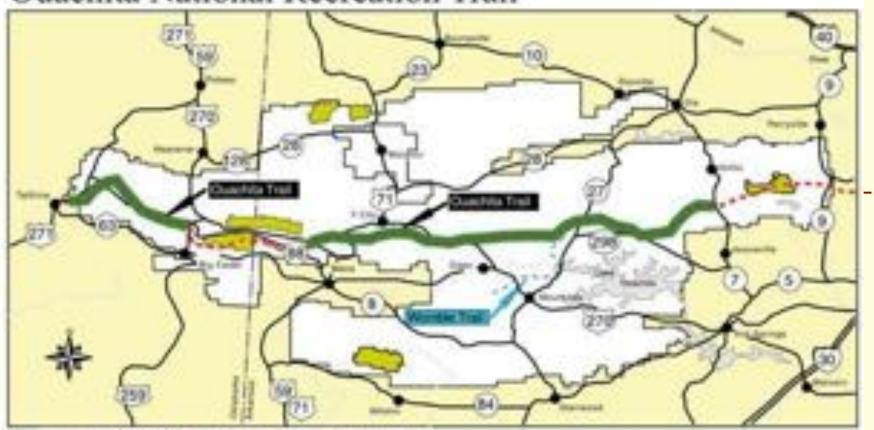




## What is Ouachita National Recreation Trail?



### Ouachita National Recreation Trail



--- Ouschita National Recreation Trail

- Open For Mountain Bikes

PMSP A



## Who Are Friends of the Ouachita Trail?



- FoOT is an Organization of Trail Users Dedicated to Maintaining the Ouachita Trail As a Healthy and Enjoyable Outdoor Recreation Asset
- FoOT is an Arkansas Non-profit Corporation
- FoOT Works With the Responsible Agencies

#### **FoOT Mission:**

FoOT is organized exclusively to provide assistance for the maintenance, enhancement and use of the Ouachita National Recreation Trail





### FoOT History



- 2000/01: Storms Devastate the Ouachita NR Trail
- 2002: Trail Heavily Overgrown; Disappearing
- 2003: Hikers and Bikers Collaborate
- Jan 2004: Organizational Meeting with USFS
- Dec 2004: 200 Miles of Trail Adopted
- Feb 2005: FoOT Incorporated as AR Non-profit
- Jun 2005: Entire Trail Adopted for First Time
- Feb 2007: IRS Exemption Under 501(c)3
- Sep 2007: First Grant Application (AHTD; with USFS)
- Nov 2008: Over 150 Members from 6 States


## FoOT History Based on Team Work



## How FoOT Operates Maintenance



- Adopt -a- Trail Program
- FoOT Patrol





- District Captains
- Special Projects

Trail Users Maintaining the Trail



## How FoOT Operates Agency Interface



### Partnership With Agencies

- Joint Efforts Accomplish Tasks Neither Could Do Alone
- Common Priorities
- Resources Flow Where Needed Most
- FoOT Fund Raising Supports USFS Projects



Jan 2008: USFS "Exemplary Volunteer Service Award"

FoOT Works with the USFS and AR SP



## How FoOT Operates Trail Users



#### Services for Trail Users

- Web Page
- Trail Condition Report
- Trail Information / Hike Planning



# Increased Trail Usage Improves Trail Condition



#### Results



#### November 2004:

- 34 Miles of Trail "Red" (Major Obstacles; difficult to follow)
- 112 Miles of Trail "Yellow" (Needs Major maintenance)
- Only 77 Miles of Trail "Green"
- Trail Usage way down

#### Nov 2008

- 6.2 Miles of Trail "Red"
- 75 Miles of Trail "Yellow"
- 143 Miles of Trail "Green"
- Trail Usage up dramatically



#### Trail Users Notice the Difference



## How FoOT Operates Future



- Take Advantage of our 501c(3)
- More Major Projects
  - Working with agencies
- Expand the String of Shelters
  - Nine (9) to Twenty (20)



We Hope to Do Even More



### Why Have We Been Successful?



- Collaboration
  - Hikers and Bikers Overcame Differences
- Cooperation
  - Partnership with Agencies from the Beginning
- One Step At A Time
  - Started Small, Simple; Expanded As We Grew and Learned
- Flexibility
  - We Learned a Lot and Were Willing to Modify as We Went
  - All Volunteers Are <u>Not</u> Equal, <u>But</u> They Are All Volunteers
- The Power of the WWW

Team Work !!!!



### What Are Our Challenges?



- Continuous Recruiting
  - All User Groups
- Improve Our Communication
  - Internal and external
- Get a <u>Lot</u> Smarter About Running a Non-profit
- Expand Experience with Grant Programs
  - Execute FoOT funded projects with the USFS
- Identify Successors to Perpetuate the Organization

We Must Perpetuate the Team