Minnesota Department of Natural Resources

Trail Case Studies



Forrest Boe

Director, Division of Trails and Waterways

Minnesota Department of Natural Resources

American Trails
19th National Trails
Symposium
Little Rock, Arkansas



Tuesday November 18th 2008

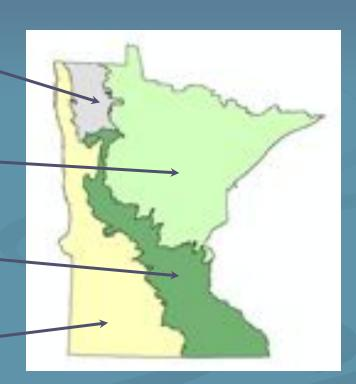
DNR Mission

- Work with citizens to conserve/ manage the state's natural resources
- Provide outdoor recreation opportunities
- Provide for commercial uses of natural resources to create sustainable quality of life



Minnesota Biomes

- Tallgrass aspen parkland
- Coniferous forest
- Deciduous forest •
- Prairie grassland





State Corridor Trails

21 State Trails

2500 Miles authorized 1250 miles developed 554 miles paved





Water Trails

30 Water Trails 4,257 trail miles





State Forests

- 5 million acres
- 58 State Forests

State Forest Trail Miles

Hiking:390

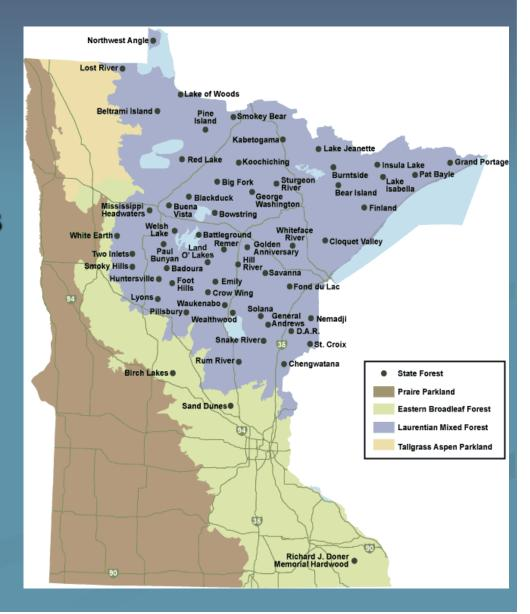
Horse: 275

Mtn. Bike: 250

Ski: 170

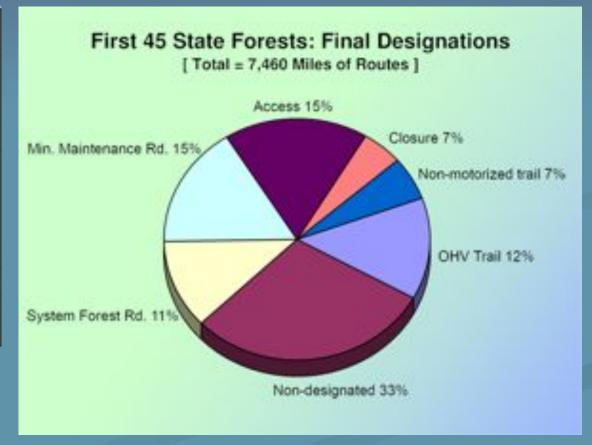
OHV: 760





Introduction: Forest Classification/ Route Designation

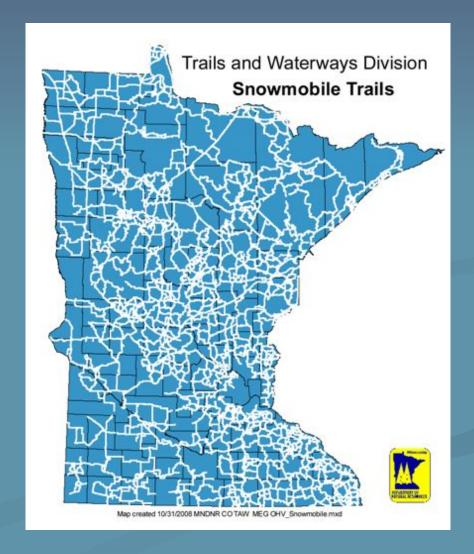
Route Designation	State Forest Land (miles) 845	
System Forest Road		
Min. Maintenance Forest Road		
Non-designated Routes* Proactive Closures In closed forests In limited forests In managed forests (forest access routes)	360 177 2,525 1,131	4,193
ATV / OHM Trail*	784	
OHM Only (Single-Track Trail)	140	
ORV Trail*	27	
Non-motorized Trails	518	





Snowmobile Trails

21,000 miles of Snowmobile Trails





Case Study Overview

Non-motorized
Motorized Gitchi-Gami State Trail

Hay Creek Unit, **Dorer State Forest**

Spider Lake Area, Foothills State Forest





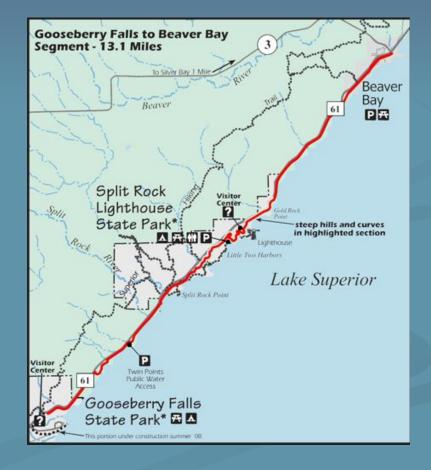
Bicycle trail developed along the shore of Lake Superior

> Currently 22.6 of the 84 authorized miles have been developed and are paved




Map of the trail from Gooseberry Falls State Park to Beaver Bay

This 14 mile corridor is the longest developed segment











Lake Superior, the largest fresh water lake in the world, provides spectacular views.

Case Study #1 (non-Motorized)

Gitchi-Gami State Trail

Rhyolite Cliff bridge

- Limited space for the trail between cliff and road
- Required geological engineering study





Rhyolite Cliff Bridge Construction Project

Cost: \$347,000









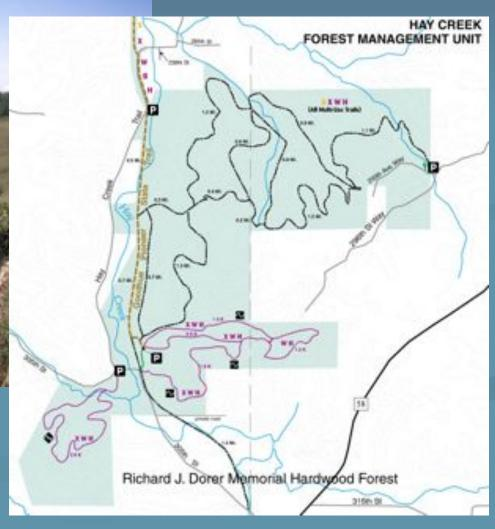
Primary use is bicycling but also used by hikers and skaters Gitchi-Gami State Trail cost per mile \$450,000








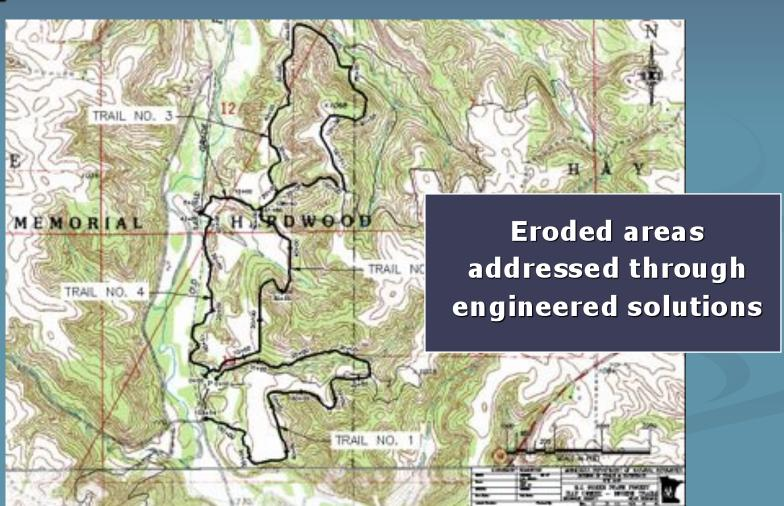
15 miles of heavily used horse trails (1,500 acres)



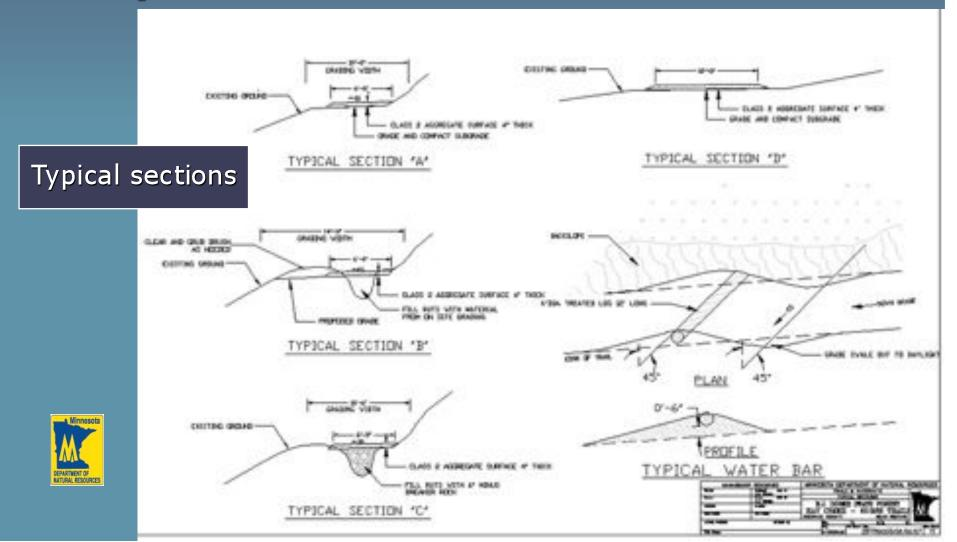
- Former logging trails
- Severe erosion problems
- Terrain varies from flat to very steep slopes
- Sandy soils can be found on many slopes


















5 miles of trail rehabilitation: Cost: \$100,000







Parking lot

- Too small
- Could not accommodate high use levels





- Doubled capacity
- 8 single car parking spaces for other trail users
- New vault toilet
- Picket lines and accessible mounting block





Parking lot renovation: Cost: \$70,000





Difficulty & trail length

Easiest to more difficult (more difficult for ATV only)

ATV only: 14.9 miles ATV, OHM, ORV: 11.4 miles

 Historic OHV use area on county and state forest lands following old logging trails and other routes like cross-country ski trails






State Forest Users

- -63% of visitors use OHV's
- -55% use an OHV while hunting
- -Median travel distance 100 miles





- Erosion problems
- Needed to make the trail sustainable
- Also needed to keep the trail enjoyable for users





Engineered solutions

Geo-links

Supports and dissipates loads on difficult soil situations Preserves soil integrity and

allows water infiltration





Geo-link project

■ ¼ mile

\$31,000

■ 435 labor hours

Before





Tower Hill Project

- Uncontrolled erosion on a user-built trail
- Ran straight up the fall line
- Trail damage
 prevented average
 users from reaching
 the scenic outlook at
 the top



Tower Hill

- Closed, restored and re-vegetated usercreated trail
- Cut a new sustainable challenging trail into the hillside
- Maintained access to the hill top





Trail Characteristics

- Now a sustainable OHV trail system
- Improved facilities
- Narrow trails
- Great day trips
- One of of the most used trail systems in the state





Outreach - Advisory & User Groups

Examples of DNR Advisory Groups and Associations/ Stakeholders

- DNR Equestrian Advisory Group
- MN United Snowmobile Association
- MN Nordic Ski Association
- (ATVAM, ARMCA, 4WDA, & MNUSA)


- MN Off-road Cyclists (Mtn. Bike)
- Lake Superior Water Trail Association
- North Country Hiking Trail Association
- MN Motorized Trail Coalition
 MN Recreational Trails Users Association



Outreach - Publications



Web resources & maps





Enforcement & Monitoring





Photo provided by the Morrison County Record, Little Falls, MN mcrecord.com Forrest.boe@dnr.state.mn.us

651-259-5615

www.mndnr.gov

