

DESIGN TEAM

City of Lexington, Kentucky

THE URBAN COUNTY GOVERNMENT

Landstory, Inc.

Strand Associates

ADAM WEBER, P.E.




Planning & Design Process





PRE-DESIGN PROGRAM DEVELOPMENT	SITE INVENTORY & ANALYSIS	SCHEMATIC DESIGN PRELIMINARY MASTER PLAN	FINAL MASTER PLAN DESIGN DEVELOPMENT	DOCUMENTATION
Refine Legacy Trail Master Plan approach and schedule to allow for integration of PR and Fundraising Campaign	Mentfly potential "special" private investmentidoor projects both within and beyond the Phase 1 scope 3 Trail Head(s) 3 Reaf Anals) 3 StraigRefetion Areas 3 Interpretine Feature Sponsonitips 3 Ardia Adventisio 3 Trail Amendes 3 Wayfinding/Signing	Prepare Markeling/PR Packet with color rendered Bustrations of discore devisionment sites Indensfly assimuted funding mejulements for basis trail system and for asch-special' donor project. Develop design criteria for special projects sublished Phase 1 Scope Assemble composition of Assemble composition of Assemble composition of Assemble composition of asamples related to each project type. Solicit programs for special capital improvement projects.	Prepare Final Trail Plan Including: 2 Trai Planing Plan 5 Indroj 6 Internetation Plan 2 Basis Trai Ingervenents 3 'Tipecia'' donor projects	Begin Construction Documentation for Phase 1 Tr Improvements



















Design Vernacular



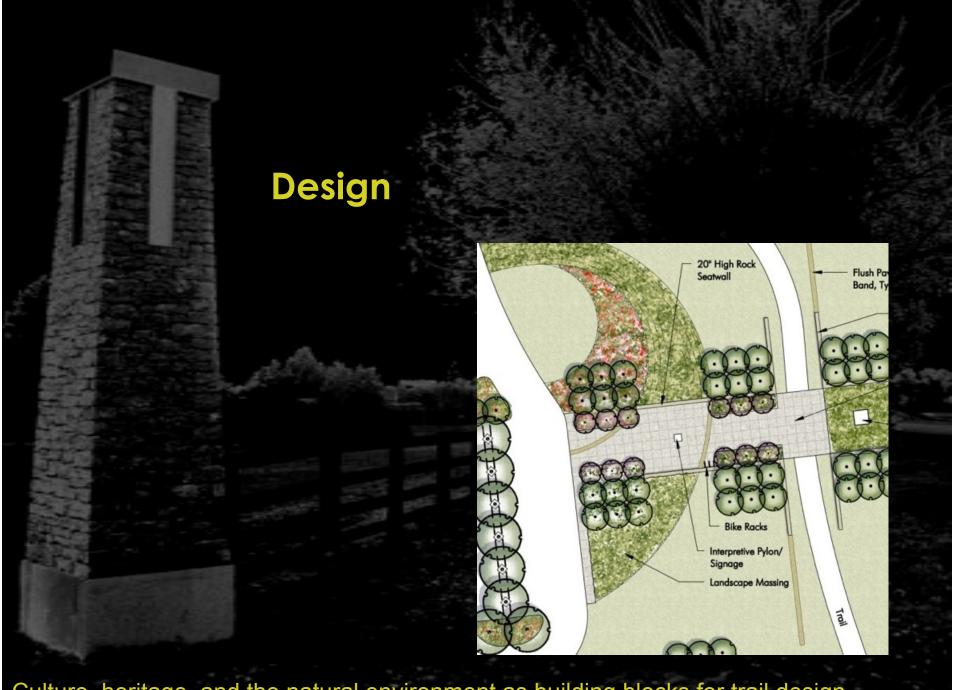



















Design Implementation


















Floodplain Challenges

















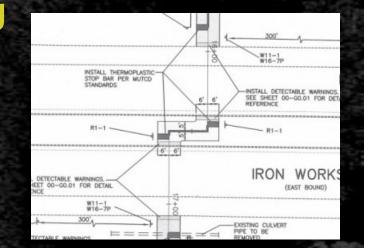
Visible Green Infrastructure








Major Road Crossing Strategies











What has this meant for the City of Lexington?

Improved connectivity
Increased tourism
Return on investment
Expanded recreation opportunities
Enlightened public education
Improved understanding of public art
Reduction of carbon footprint



