
Missouri Equestrian Survey Understanding Horse Riders' Trail Use

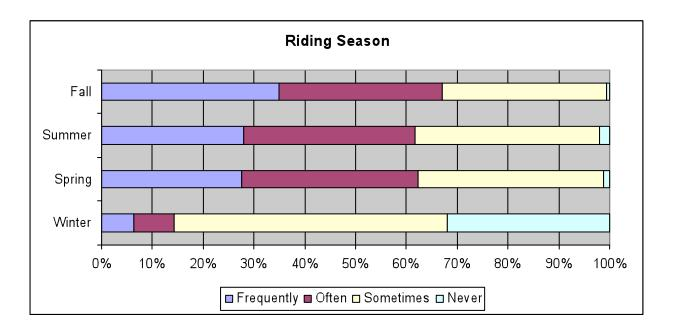
Tom Treiman Heather Scroggins Michele Baumer

Rider Survey

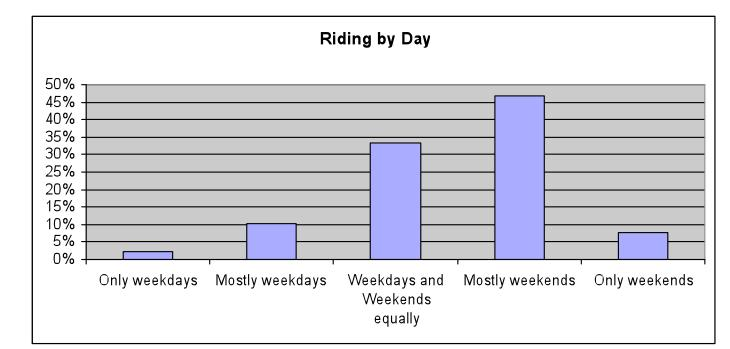
- Traditional self-administered mail back questionnaire (Dillman 2000).
- Sampling frame from NASS list of property owners with horses
- Randomly drew 5,000 names
 - 1st Mailing Feb. 2008
 - 2nd Mailing Mar. 2008
- 48% response rate (2,286 in)



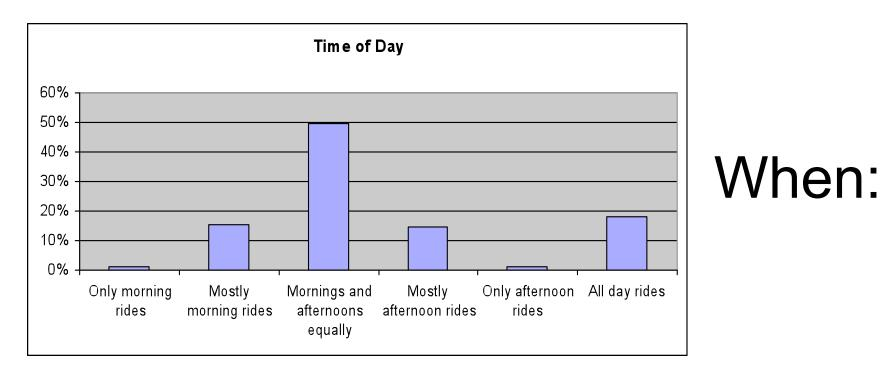


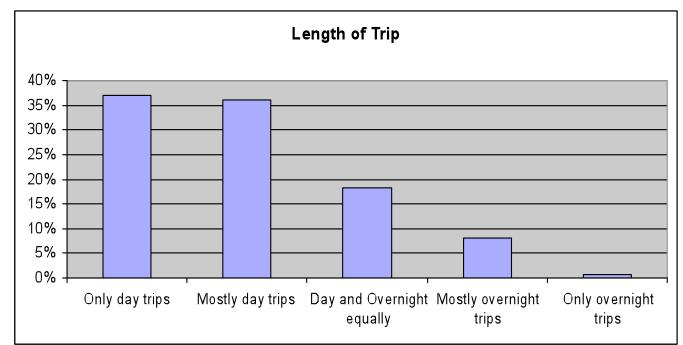


When:

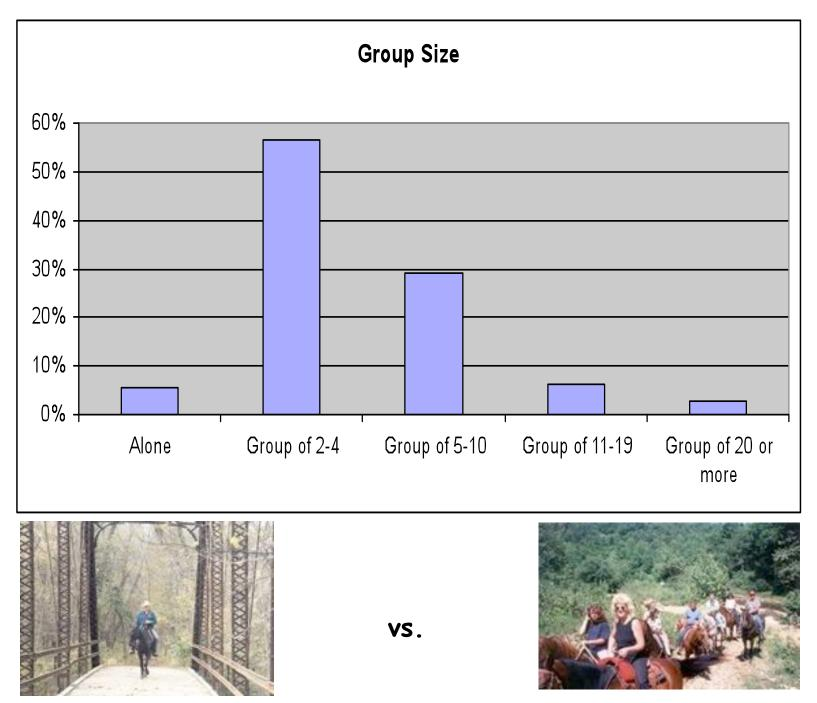


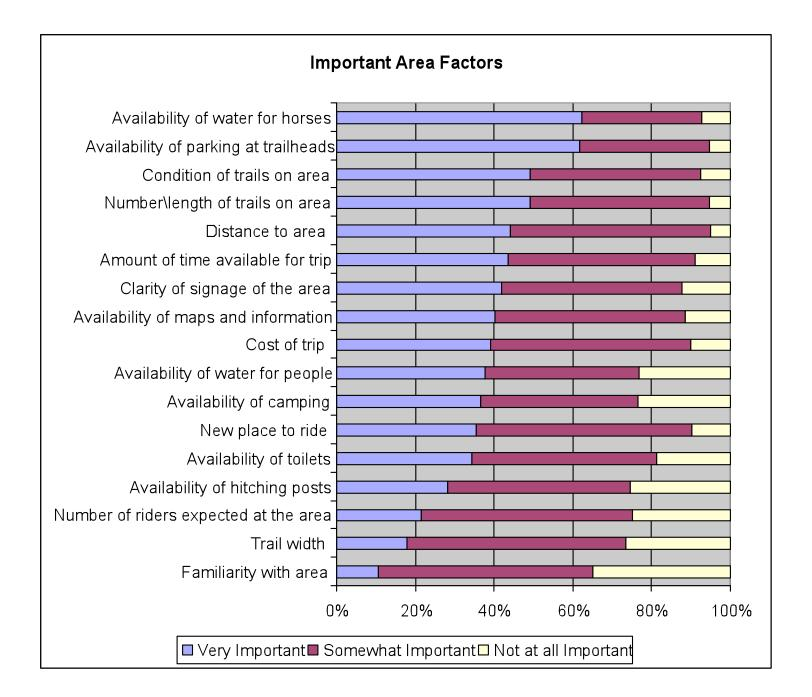


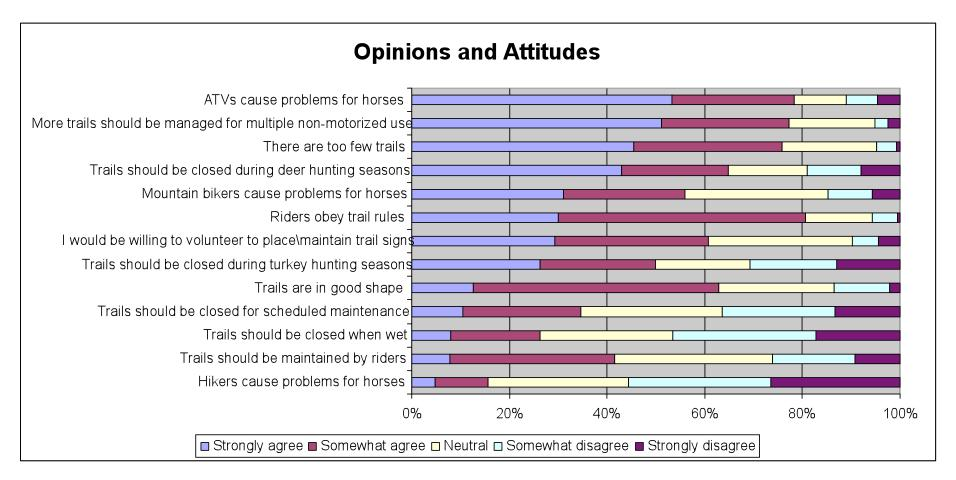






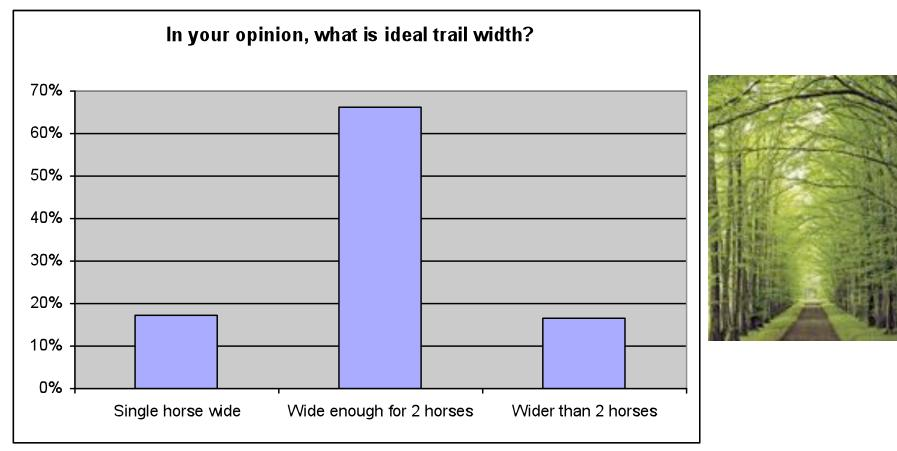


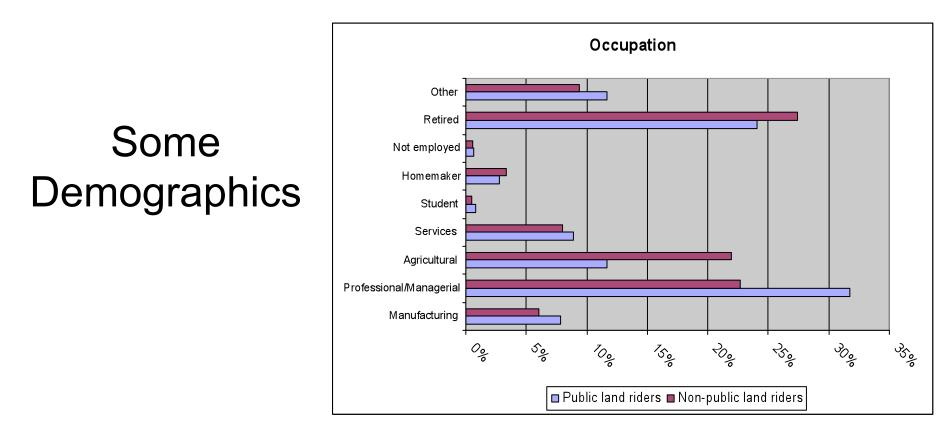


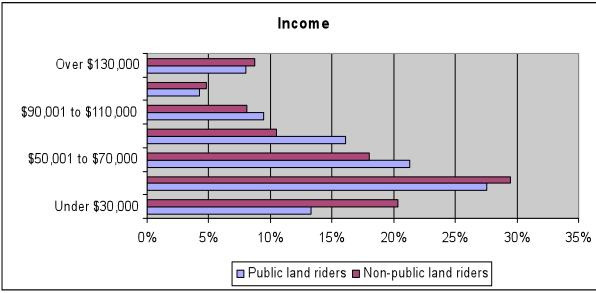




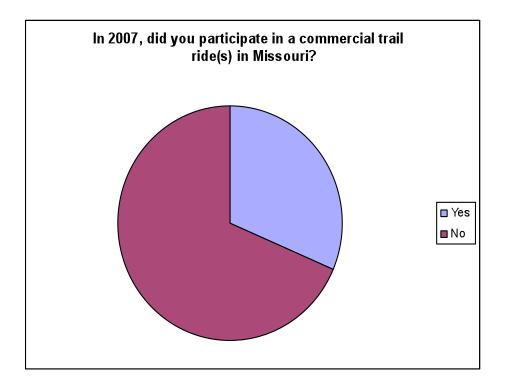
More about trails





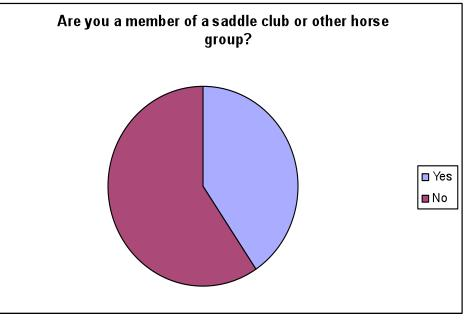


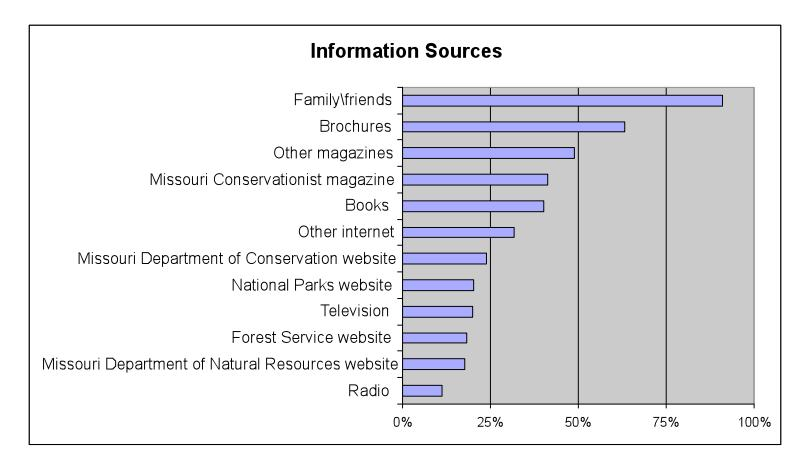




Other Characteristics



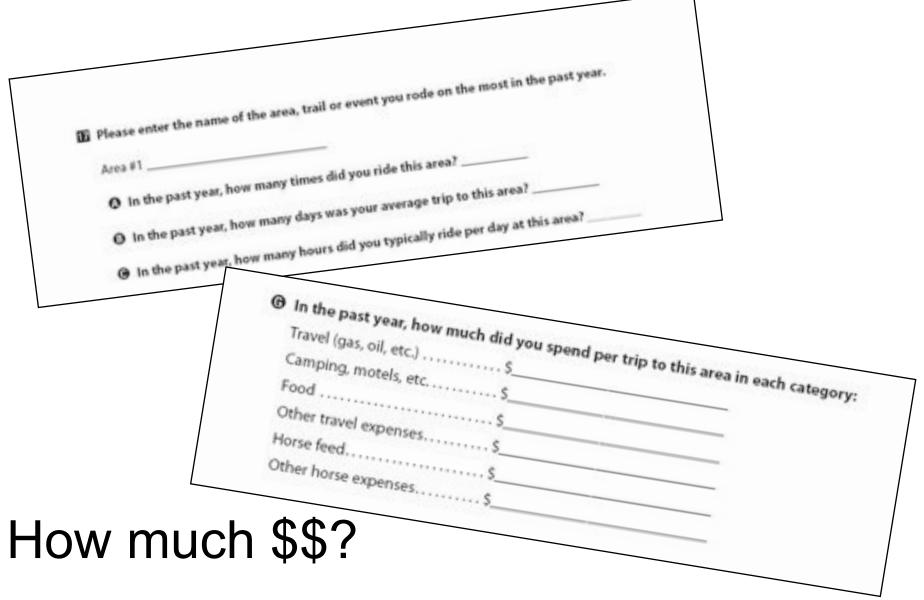








Where and how often?



Trips to Missouri Public Land (2007)

	Owner	Trips	Areas
	City owned\run	185	3
	COE	12,668	10
	County owned\run	4,873	7
	DNR	27,818	22
	MDC	68,877	58
	NPS	14,285	6
	USFS	35,925	29
	Other	16,713	4
	Total	181,343	139

Economic Impacts

- Riders on Missouri's public lands spent an estimated total of **\$26.9** million on their rides
- Total impact of over \$48 million,
 - supporting a total of over 600 full-time jobs
 - contributing over \$7.7 million dollars in taxes
 - including \$1.6 million in sales tax.
- Note that these numbers are for trail rides and do not include the impact of "on the farm (or stable)" expenditures.







Lost of comments

- "More trails!"
- "Don't close trail X!!"



- "Because of gas prices, I rode less this year"
- "I didn't ride as much as usual due to health problems"
- "We think you're doing a great job BUT..."

