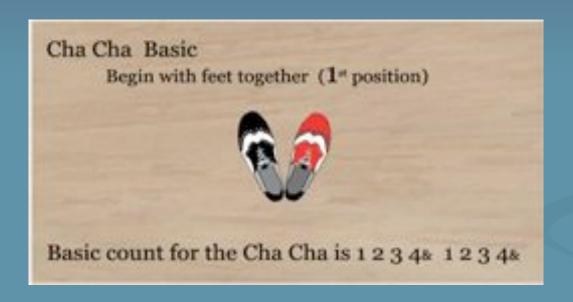
Chippewa Cha-cha

Partnering to Manage Roads and Trails in the Chippewa Area



Jack Olson

Trail Planner

MN Dept. of Natural Resources

19th National Trails Symposium Little Rock, AR November 15 – 18, 2008





Chippewa Cha-cha

Partnering to Manage Roads and Trails in the Chippewa Area

- The Ballroom
- The Prom
- The Partners
- The Moves and Missteps
- The Encore



The Ballroom

- 2+ million acres
- Headwaters of the Mississippi River
- Lakes
- 4,000+ miles of roads and trails









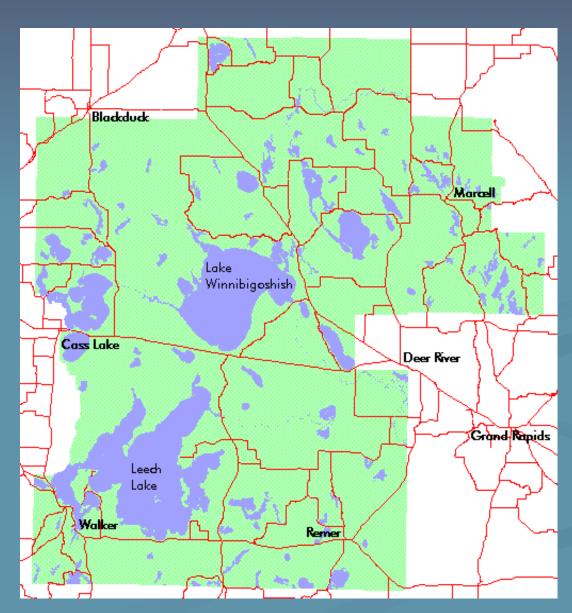




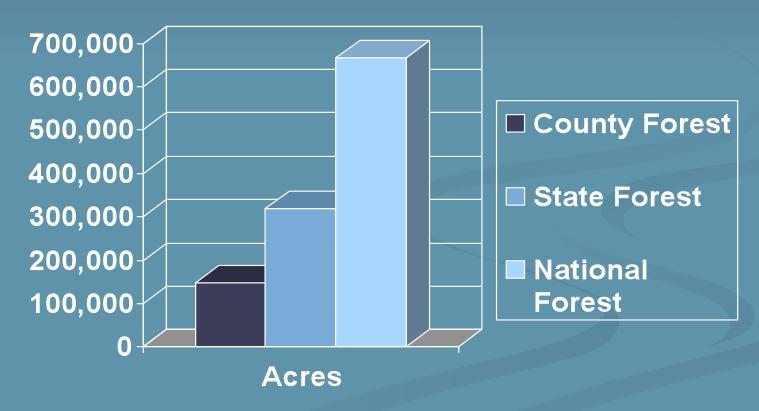












Chippewa Area – North Central Minnesota Major Trails



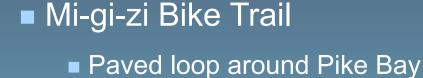




- North Country National Scenic Trail
 - ~ 60 miles in the Chippewa NF
 - Hiking and other non-motor uses
- Heartland and Paul Bunyan State Trails
 - ~50 miles in Chippewa Area
 - Paved
 - Biking, snowmobile, horse
- Soo Line Trail North
 - ~50 miles in the Chippewa NF
 - ATV, snowmobile

Chippewa Area – North Central Minnesota Other Trails







Often near campgrounds or historic sites



- Developed in habitat management areas
- About a dozen locations
- Fall use by hunters
- Many also used by x-c skiers and mountain bikers in other seasons





Chippewa Area – North Central Minnesota Forest Roads



- Maintained by County, State, and Federal Forestry Agencies
 - National Forest Roads ~2,500 miles
 - State Forest Roads ~115 miles
 - County Forest Roads ~30 miles
- Motor Vehicle Use Policies Vary
 - By Agency
 - By Vehicle Type (Highway Licensed, ORV)
 - By Road Class



Chippewa Area – North Central Minnesota Other Routes







- May have been created by timber harvest, resource management, or user-developed
- public motor vehicle use in mindMileage and location changes due to resource

These routes rarely located or designed with

- Mileage and location changes due to resource management, use levels, vegetative growth, beaver activity, etc.
- Motor vehicle policy varies widely



The Prom

Chippewa Interagency Travel Management Planning

■ Federal, State, County, Tribal Agencies

■ Planning – Oct. 2005 to Nov.2006

Decisions and Implementation 2007-08



Rapid growth in ORV registrations



Increasing ORV use on public forest lands



Intermingled ownership in the Chippewa area



Public confusion due to differing legal and policy frameworks



- Classifiy all state forest lands for motor vehicle use
- Designate routes to be managed as Roads or Trails
- Applies to county-managed land within state forests
- Complete on 4+ million acres by December 2008



- Designated routes for use by vehicle type and time of year
- Motor Vehicle Use Map
- Chippewa project specifically addressed ORVs, not highway vehicles





Project Goals





- Eliminate vehicle use on routes with high impacts
 - Erosion or rutting
 - Sedimentation of surface waters
 - Previously designated non-motorized trails and areas
- Reduce confusion due to differing rules and policies



The Partners

- US Forest Service Chippewa National Forest
- Minnesota Department of Natural Resources
- Beltrami, Cass, Itasca Counties
- Leech Lake Band of Ojibwe
- Chippewa Area Residents and Minnesota Citizens















The Moves

- Collaborative Approach
- Meaningful Public Involvement
- Geographic Information System



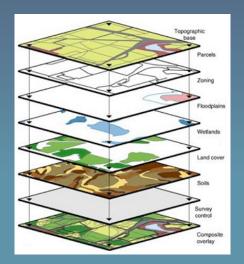


- Collaboration
 - Management Level Steering Group
 - Staff Level Work Groups
 - Joint Work Sessions



- Public Involvement
 - 5 Pre-planning Open Houses Jan. 2006
 - Interagency Newsletters
 - 3 Public Review Meetings Oct. 2006
 - Response to Comments








- Geographic Information System
 - Inventory from all agencies
 - Single Route File
 - Use DNR Designation Tool
 - Export to Agency Systems



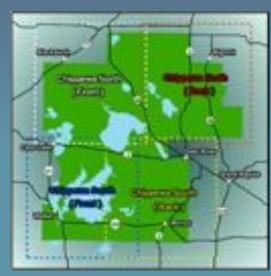
The Missteps

- No updating of route designation database
- Still no interagency user map
- Limited public education effort




Route Designation Database

- Reversion to agency operational systems
- Needed for interagency user maps
- Follow-up on easement and jurisdiction questions





- Interagency User Map
 - Single map showing motor vehicle routes on all public forest lands
 - Expected based on current snowmobile system maps
 - Useful for trip planning, Trail
 Ambassadors, Law Enforcement

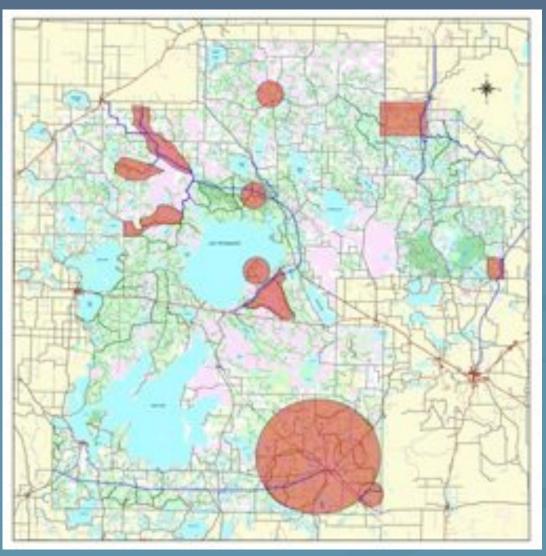


- Ongoing Public Education
 - Some single agency efforts
 - Continue discussion of acceptable and unacceptable uses and impacts
 - Reduce confusion about rules



The Encore

- Planning for longer distance, interconnected ORV trails
- Addressing hunting and utilitarian uses of ATVs on public forest lands
- Monitoring use and managing trails







jack.olson@dnr.state.mn.us

218-833-8716

mndnr.gov

