



TRAILS ALONG THE RESERVOIRS GREAT FALLS, MONTANA



Morony Dam Road

Welcome to some of the best biking, running and hiking trails in Montana!

Explore the scenic, historic and challenging Missouri River canyon along the reservoirs.

DIRECTIONS

To reach the Lewis & Clark Overlook, follow River Drive N to Giant Springs Road and drive along the river to the Overlook. To reach the Rainbow Trailhead, follow 15th Street N to Rainbow Dam Road and drive 6 miles to the trailhead. To get to the Ryan and Sulphur Spring Trailheads follow 15th St. N and drive 5 miles north of Great Falls on US 87 to the Morony Dam Road turnoff and follow the signs.



HERITAGE GREENWAY

NorthWestern Energy owns and operates the five hydroelectric facilities on the Missouri River in the Great Falls area - Black Eagle, Rainbow, Cochrane, Ryan and Morony. In 1999 the Montana Power Company, former owner of the facilities, donated a 2,415 acre conservation easement along Rainbow, Cochrane, Ryan and Morony reservoirs to Montana State Parks. A second donation to Montana State Parks was a public trail easement through these lands to provide recreational opportunities. The Montana Power Company also partnered with The Conservation Fund to convey about 435 acres of lands at Sulphur Spring to Montana State Parks.

The Lewis & Clark Heritage Greenway, located on NorthWestern Energy property on the north shoreline of the Missouri River, permanently protects more than 12 miles of river frontage from commercial and residential development while providing recreational access and opportunities to residents and visitors. The greenway is cooperatively managed by NorthWestern Energy, Montana State Parks, the US Forest Service and



THE LEWIS & CLARK

While this great selection of single track trail east of town are managed by the agencies, they were designed and

www.thetrail.org

Ryan Dam Road

built by hard core bikers with a dream.

Experience an amazing 4 minute video of mountain bike riders raging along miles of South shore single track in the "Maps" section of

Look through the Year End Report and see what our non-profit Recreational Trails, Inc. (RTI) group is doing for trails in the Great Falls area and how YOU can help!

River's Edge Trail Website







RYAN ISLAND DAY USE AREA

Ryan Dam Roa

The Ryan Island Day Use Area, managed by NorthWestern Energy, includes paved accessible paths, rest rooms, picnic tables, interpretive panels and fantastic views of Ryan Dam and "The Great Falls of the Missouri". The island is open daily from 8:00 AM until dark from Mother's Day through Labor Day. Parking and restroom facilities are available to accommodate visitors during the off season.



SULPHUR SPRING TRAIL

Walk this 1.8 mile pedestrian-only

learn the story of these mineral

waters that provided a cure for

Sacagawea, the Indian woman

on the Lewis and Clark Expedition

Morony Dam Road


trail downstream to the spring and

FISHING INFORMATION

Fishing from motorized or non-motorized boats is allowed upstream of Broadwater Bay, on Rainbow Reservoir and below Morony Dam. Information on fishing from motorized and non-motorized boats is available from Region 4 FWP, 4600 Giant Springs Road, and (406) 454-5840.

Fishing from the shore is allowed except where posted near the Dams.

Swimming and boating are NOT allowed between Rainbow Dam and Morony Dam.





HELP TRAIL MANAGERS

The trail between Rainbow Trailhead and Sulphur Spring Trailhead on the north shore and Lewis & Clark Overlook and Whitmore Ravine on the south shore are managed by Giant Springs State Park (406) 727-1212. The south shore trail between Whitmore Ravine and Cochrane Dam is managed by the City of Great Falls (406) 771-1265. The pedestrian-only Sulphur Spring Trail is managed by the USDA Forest Service (406) 727-8733.

To report emergencies dial 9-1-1. To report illegal use of motor vehicles, vandalism, trail hazards or use after dark, call 1-800-TIP-MONT or the Cascade County Sheriff Department at 406-454-6848.






Funding for this River's Edge Trail Map was provided by

Thank you.

donation to: River's Edge Trail, P.O. Box 553, Great Falls, MT 59403. To help improve and extend the trail send your tax-deductable







- Lewis & Clark Overlook Trailhead Rainbow Trailhead . Upper Ryan Parking
- 4. Ryan Trailhead 5. Sulphur Spring Trailhead

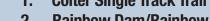


ATTRACTIONS


- 2. Rainbow Dam/Rainbow Falls
- **Crooked Falls**
- **Power Pole Single Track Trail**
- Mayhem Single Track Trail
- **Cochrane Dam**

- 12. Lost Fork Loop





- **Whitmore Ravine**
- **Crooked Falls Managed Natural Area**
- 9. Ryan Dam/Great Falls of the Missouri
- 10. Ryan Island Day Use Area
- 11. Ryan Stone Building
- 13. Box Elder Creek
- 14. Dry Waterfall
- 15. Morony Dam/Boat Ramp
- 16. Sulphur Spring
- 17. Belt Creek confluence





THE MAYHEM TRAILS

Welcome to Great Falls' premier expert trail riding experience. The Mayhem Trail offers an exciting variety of opportunities, especially for an expert trail user. Follow the river as you lose yourself along the mighty Missouri's beautiful corridor. You will find trails that will challenge your technical abilities and reward you with the secrets of flow. The Mayhem Trail twists and turns along the riverside bluffs to Cochrane Dam and connects with more single track trails leading to Ryan Dam, the Great Falls of the Missouri and scenic Box Elder Canyon. All trails are multi-use